RESEARCH ARTICLE



Iron islands in the Amazon: investigating plant beta diversity of canga outcrops

Caroline Oliveira Andrino^{1,2}, Rafael Gomes Barbosa-Silva^{1,2}, Juliana Lovo^{1,2}, Pedro Lage Viana², Marcelo Freire Moro³, Daniela Cristina Zappi^{1,2}

I Instituto Tecnológico Vale, Belém, Pará, Brazil 2 Museu Paraense Emílio Goeldi, Coordenação Botânica, Belém, Pará, Brazil 3 Instituto de Ciências do Mar (Labomar), Universidade Federal do Ceará, Fortaleza, Ceará, Brazil

Corresponding author: Caroline Oliveira Andrino (coliveiraandrino@gmail.com)

Academic editor: Ricarda Riina	Received 27 May 2020	Accepted 15 August 2020	Published 28 October 2020
--------------------------------	----------------------	-------------------------	---------------------------

Citation: Andrino CO, Barbosa-Silva RG, Lovo J, Viana PL, Moro MF, Zappi DC (2020) Iron islands in the Amazon: investigating plant beta diversity of canga outcrops. PhytoKeys 165: 1–25. https://doi.org/10.3897/phytokeys.165.54819

Abstract

The world's largest mineral iron province, Serra dos Carajás, is home to an open vegetation known as canga, found on top of isolated outcrops rising out of the Amazon rainforest. Over one thousand vascular plants species have been recorded in these canga sites, including 38 edaphic endemics. A new survey adds to our investigation of biogeographic relationships between sixteen canga outcrops and the effect of the distance between site pairs on the number of shared species, regional species turnover and species distribution patterns. Plant collecting expeditions to the westernmost site, the Serra de Campos of São Félix do Xingu (SFX), were carried out followed by the identification of all collected specimens and the creation of a species database, built to perform biogeographical analyses. Floristic relationships among the sites were investigated regarding their similarity, using multivariate analyses. The correlation between canga areas and species richness was tested, as well as the geographical distance between pairs of outcrops and their shared species. Vascular plants at SFX total 254 species including 17 edaphic endemics. All canga sites are grouped with 25% of minimum similarity, and the SFX falls within a large subgroup of outcrops. The total species number shared between site pairs does not change significantly with geographical distance but is positively correlated with the area of each outcrop. Meanwhile, shared endemic species numbers between site pairs decline when geographical distance increases, possibly imposed by the barrier of the rainforest. Our data suggest higher shared similarity between the largest and species-richest sites as opposed to geographically nearby sites, and provide useful insight for drafting conservation and compensation measures for canga locations. The size of the canga outcrops is associated to higher floristic diversity but connectivity among islands also plays a role in their similarity.

Keywords

campo rupestre, edaphic endemism, island-like habitats, Neotropical mountains, plant species diversity, rainforest, vascular plant survey

Copyright Caroline Oliveira Andrino et al. This is an open access article distributed under the terms of the Creative Commons Attribution License (CC BY 4.0), which permits unrestricted use, distribution, and reproduction in any medium, provided the original author and source are credited.

Introduction

Mountaintops are often compared to sky-islands, as their vegetation is often distinct from the surrounding lowlands (Alves and Kolbek 2010; Barres et al. 2019). Montane habitats have been scrutinized due to their high species richness and complexity (Särkinen et al. 2012; Antonelli 2015; Kok et al. 2017), arousing scientific interest and have been featured since the first biogeographic studies (Humboldt 1805). In the Amazonian context, open vegetation predominates on exposed rocky surfaces on mountaintops, as opposed to the surrounding lowland rainforest. This vegetation may occur on isolated granite and gneiss inselbergs and quartzitic tepuis, usually above 900 m a.s.l. (Prance 1996; Riina et al. 2019), or over iron-ore conglomerates in the campo rupestre on canga (CRC), found between 600 and 800 m a.s.l. (Viana et al. 2016; Mota et al. 2018; Zappi et al. 2019). There are also island-like lowland ecosystems, such as white sand campinaranas, savannas, and low elevation granitic domes or inselbergs, associated with arenitic and often waterlogged soil in the Amazon region (Gröger and Huber 2007; Adeney et al. 2016; Costa et al. 2019; Henneron et al. 2019; Devecchi et al. 2020).

Canga is the lateritic duricrust that covers a supergene iron ore, with poorly developed soil and moderately hard rocks that are very resistant to erosion and permeable (Gagen et al. 2019). The iron-rich canga presents a series of restrictions to plant establishment, including shallow and rocky soils, high insolation levels, elevated temperatures at ground level, extreme water regime – waterlogged soil alternating with up to five months of drought, added to the presence of metals at potentially toxic concentrations (Schettini et al. 2018). The vegetation in the canga has specific strategies to survive in these stressful edaphic conditions (Gagen et al. 2019), and these conditions have favoured the diversification of edaphic endemic species that are exclusive to the CRC associated with the iron-rich substrate (Giulietti et al. 2019).

Species isolation caused by environmental conditions contrasting with the surrounding forests and associated with the mosaic of different geomorphological situations in the canga creates also an abundance of micro-habitats (Jacobi et al. 2007; Mota et al. 2015; Silva et al. 2020). It is known that such micro-habitats may be linked to multiple speciation events, and the occurrence of endemism (Bonatelli et al. 2014; Leal et al. 2016; Fiorini et al. 2019; Perrigo et al. 2019; Mota et al. 2020).

The first botanical studies on the iron islands of the Serra dos Carajás began in the late 1960s. However, the floristic knowledge was not synthetized and organized until the Flora of the canga of the Serra de Carajás (FCC) project was completed in 2018 (Viana et al. 2016; Mota et al. 2018). This recent flora increased the number of recorded species to 1042 vascular plants (Mota et al. 2018; Salino et al. 2018), and a number of species were confirmed as endemic to the local canga habitat, with 38 species occurring exclusively on this substrate in an area of occupancy of less than 150 km2 (Giulietti et al. 2019). In terms of phytophysiognomies, three major groups were defined by Mota et al. (2015) for Carajás: canga vegetation (scrub, bare slab, nodular canga and low forest grove), hydromorphic vegetation (bogs, temporary lagoons, permanent lakes, temporary streams, buriti palm lakes, swampy forest) and other associated forests (mostly at the edge of canga outcrops).

Due to historic reasons, collection efforts of the FCC project prioritized some areas of canga, while others still lack in-depth studies. For instance, a research in the canga of the Serra Arqueada (SA) in the municipality of Ourilândia do Norte has recently been completed (Fonseca-da-Silva et al. 2020), while the outcrops located within the recently created Parque Nacional dos Campos Ferruginosos (PNCF) are still in need of further investigation (Zappi et al. 2019). Giulietti et al. (2019) mentioned the existence of an interesting, isolated area of canga located c. 160 km southwest of the area studied by the FCC known as Serra de Campos, in the municipality of São Félix do Xingu (SFX).

This study aims to investigate plant distribution and biogeographical patterns that connect the island-like habitats of canga outcrops isolated within an Amazonian rainforest matrix. We evaluated species distribution in the different sites in order to observe whether canga vegetation has elevated levels of beta diversity and whether the flora of each outcrop will be more dissimilar to other outcrops as the geographical distance increases. We provided the first checklist of vascular plants growing on canga at the Serra de Campos of São Félix do Xingu (SFX), to add to the dataset we built to investigate the floristic relationship between canga areas, aiming to improve our understanding of the rich and diverse flora of the region.

Methods

Characterization of the overall study area

The CRC are found in the region of Carajás, located in the southeast part the State of Pará (Viana et al. 2016; Zappi et al. 2019), one of the largest mineral provinces in the world (Ab'saber 1986). At the Serra dos Carajás, the CRC appears atop a series of outcrops that form discontinuous island-like habitats of open, shrubby or grassy vegetation within a dense matrix of rainforest in the southeastern Amazon basin (Mota et al. 2018).

Most of the ferruginous island complex in the southeastern Amazon is within areas protected at different levels. The Serra Norte (SN1, SN2, SN3, SN4, SN5, SN6, SN7, SN8), the Serra Sul (S11A, S11B, S11C S11D) are located in the Floresta Nacional de Carajás, which is an area of sustainable use and thus subject to anthropogenic pressures, and iron ore mining currently occurs in areas SN4, SN5 and S11D. The Serra da Bocaina and Serra do Tarzan are the only fully protected areas, and are both inserted within the Parque Nacional dos Campos Ferruginosos (PNCF). However, the Serra Arqueada and Serra de Campos of São Félix do Xingu have no legal protection.

Floristic list of Serra de Campos

The Serra de Campos (SFX) is a canga outcrop found in the municipality of São Félix do Xingu, southeastern Pará state, Brazilian Amazon. It represents the westernmost limit of the Serra dos Carajás, a complex of ferruginous highland outcrops that extends eastwards to the Municipality of Curionópolis, totalling 126 km2. The plateaus previously studied in the scope of the FCC project (Viana et al. 2016) are found in the Municipalities of Parauapebas (Serra Norte – SN1 to SN8), and Canaã dos Carajás (Serra Sul – S11, Serra do Tarzan – ST and Serra da Bocaina – SB). The SFX comprises two plateaus measuring c. 9 km2, distant about 1 km from each other, known as SFX1 and SFX2 (Fig. 1). The largest of the two plateaus, known as SFX2, extends for 8.5 km and covers an area of 7.6 km2, while SFX1 is 2.5 km long, measuring 1.4 km2. The plateaus are located at 6°23'41"S, 51°52'25"W, with altitudes ranging from 580 to 730 m. a.s.l. (Fig. 1). Distant about 80 km west from SA, the SFX can be accessed through the Municipality of São Felix do Xingu first by crossing the Rio Fresco then taking a road that goes through farmland, leading, after a steep climb, to the canga plateaus.

Botanical specimens from SFX deposited in herbaria prior to this study were located through an online search at the Herbarium of the Museu Paraense Emílio Goeldi (MG) and Herbário Ezechias Paulo Heringer (HEPH) (acronyms according to Thiers, continuously updated). Prior to our expeditions, specimens at MG were collected in the 1990's by João Batista Fernandes da Silva and include the type of *Mimosa dasilvae* A.S.L. Silva & Secco and several gatherings of Orchidaceae, while HEPH currently holds collections made by Annajulia Elizabeth Heringer Salles and J.B.F. Silva in 2001. All materials available in these collections were analyzed and included in this study.

Four plant collecting expeditions were carried out between 2016 and 2019 (May 2016, April 2017, March 2018, October 2019), aiming to collect fertile material of all vascular species. Collecting method followed Filgueiras et al. (1994) with random walks covering the accessible parts of both plateaus, attempting to stop every 1 km to sample the vegetation and collect fertile specimens. We aimed to visit diverse vegetation types, including open canga slabs, nodular canga, canga scrub, palm swamps (buritizais) and temporary lagoons (Mota et al. 2015)

The samples collected were identified to species by comparing their macroscopic and microscopic morphological features with available bibliography, against herbarium collections (physically and on-line) and also consulting key family specialists. Voucher specimens were deposited at MG. Only one collection number per taxon is cited in the present floristic list. A full specimen list is provided in supplement S1. Species names follow Flora do Brasil online (Flora do Brasil under construction), family delimitation followed APG IV (Angiosperm Phylogeny Group 2016) and author abbreviations follow IPNI (2019).

Database of the distribution of the flora of Serra dos Carajás

Seed plant species distribution data were assembled from the FCC project (Mota et al. 2018), with the compilation of a database comprising 3228 occurrences of 823 species (Zappi et al. 2019). The updates included 23 recent new occurrences for SN1, SN4, SN5, SN7, S11D, and the Serra da Bocaina based on recently collected herbarium material; 149 species for SA (Fonseca-da-Silva et al. 2020); and the newly prepared dataset of SFX. The assembled database comprises 909 seed plant species recorded in CRC at the Carajás

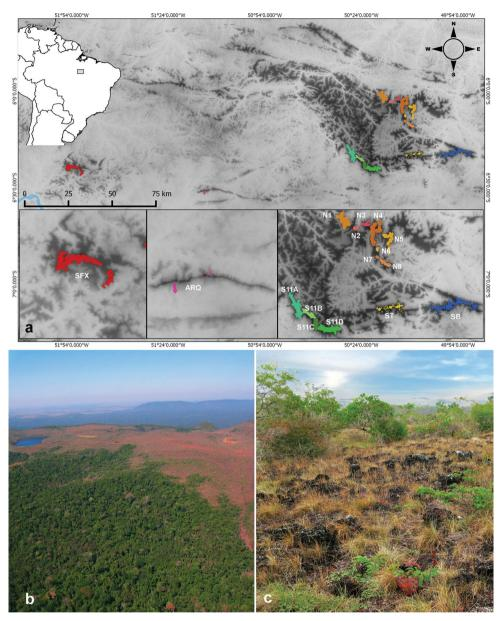


Figure 1. a Geographic location of the present study site at SFX and the other study areas from Carajás complex **b** aerial view of an island of *canga* vegetation surrounding by the rainforest (Photo: Leonardo Vianna) **c** *Serra de Campos* of *São Félix do Xingu* (SFX) phytophysiognomy with shrubby and grassy vegetation.

complex, including 16 sites (SN1, SN2, SN3, SN4, SN5, SN6, SN7, SN8, S11A, S11B, S11C, S11D, ST, SB, SA and SFX). For the purpose of our analyses, exotic, invasive and weedy species were removed from the dataset as identified in (Giulietti et al. 2018), resulting in 893 species analysed. The code assigned for each site is found in Table 2.

Biogeographical analyses of the flora of canga sites in the Carajás complex

To perform the biogeographical analysis of the CRC of the Carajás complex, the species database was used to investigate the floristic similarity and shared endemicity between different mountaintops across canga sites. Invasive exotic species recorded in each site were excluded from this analysis, as well as specimens with imprecise identification, Lycophytes, and Monilophytes. Floristic similarity between sites was calculated using a presence-absence Matrix (S2, Suppl. material 1) to perform multivariate analysis using ordination and group multivariate methods using the Vegan package in R (Oksanen et al. 2010). We constructed a matrix showing the presence of each species in each site and subjected it to ordination and grouping analyses using a Non-metric Multidimensional Scaling (NMDS) and Unweighted Pair Group Method with Arithmetic mean (UPGMA), respectively. Both analyses used Sorensen (Bray-Curtis) index (Legendre and Legendre 2012) to reflect beta diversity between sites.

To investigate the floristic richness of sites in relation to the size of each outcrop we used the species count for each canga outcrop and, employing GIS, we calculated the area of each outcrop in square kilometres. A linear model of the recorded richness versus area of each outcrop using the 'glm' function with Gaussian model was prepared in R. Because the outcrops were subjected to a large collecting effort during the 'Flora of Carajás' Project, we assumed that they were adequately sampled. We also evaluated whether the total number of species and of endemic species shared between sites were significantly related with the geographical distance between them. We computed the centroid of each outcrop using GIS and calculated the geographical distance between the centroids of all outcrop pairs. We tested the normality of the residuals of the models with the Shapiro-Wilk test to see whether the residuals significantly departed from normality. If these did not significantly differ from normality, we accepted the p value of the model. If the residuals differed from normality, we analysed the data using non parametric Spearman's correlation to evaluate if the correlation was significant.

Results

Plant species in canga vegetation at Serra de Campos

This study recorded a total of 254 species, of which 248 are seed plants, five ferns and one lycophyte in the SFX (Table 1). The richest families recorded are Fabaceae (22 species), Poaceae (21 spp.), Cyperaceae (15 spp.), Orchidaceae (12 spp.) and Rubiaceae (12 spp.). The five richest genera are *Mimosa* (Fabaceae), with 5 species, *Cyperus* and *Rhynchospora* (Cyperaceae), with 4 species each, and *Borreria* (Rubiaceae) and *Aechmea* (Bromeliaceae), with 3 species each. Thirty-seven species are new records for the CRC of the *Carajás* complex. From these new records, seven belong to the family Orchidaceae, five are new records of Fabaceae, three Annonaceae, and three Sapindaceae. A yet undescribed species of Lauraceae was found in SFX, belonging to the genus *Dicypellium* (*Dicypellium* aff. *caryophyllaceum* (Mart.) Nees – PLV 6100, Table 1; Fig. 2).




Figure 2. Representative species of canga in new dataset, SFX a Axonopus longispicus (Döll) Kuhlm
b Dicypellium aff. caryophyllaceum (Mart.) Nees c Inga heterophylla Willd d Ipomoea decora Meisn
e Matelea microphylla Morillo f Mimosa dasilvae A.S.L. Silva & Secco g Nepsera aquatica (Aubl.) Naudin
h Ouratea cearensis (Tiegh.) Sastre & Offroy i Pachyptera incarnata (Aubl.) Francisco & L.G. Lohmann
j Passifora picturata Ker Gawl. k Phyllanthus minutulus Mull.Arg. I Rodriguezia lanceolata Ruiz & Pav.

Table 1. Vascular plant species from Serra de Campos of São Félix do Xingu (SFX), discriminated by novelties for Flora of the canga of Carajás according to Mota et al. (2018) and Fonseca-da-Silva et al. (2020) endemism in canga outcrops according to Giulietti et al. (2019); endemism in Serra de Campos, and life form and voucher information for each species. Collectors: AHS: Anajulia Heringer Salles; BF: Bruno Fernandes Falcão; COA: Caroline Oliveira Andrino; DCZ: Daniela Cristina Zappi; JBFS: João Batista da Silva; MN: Matheus Nogueira; MP: Mayara Pastore; PLV: Pedro Lage Viana. *Invasive exotic species.

Taxa	New for Carajás Flora	Endemic canga	Endemic SFX	Life form	Voucher
Lycophyte		0			
Selaginellaceae					
Selaginella radiata (Aubl.) Spring.				Herb	DCZ 4055
Monilophytes					
Dennstaedtiaceae					
Pteridium arachnoideum (Kauf.) Maxon				Herb	DCZ 4002
Polypodiaceae					
Microgramma persicariifolia (Schrad.) C.Presl				Herb	DCZ 4066
Pleopeltis polypodioides (L.) Andrews & Windham				Herb	DCZ 3922
Serpocaulon triseriale (Sw.) A.R.Sm.				Herb	DCZ 4037
Pteridaceae					
Doryopteris collina (Raddi) J.Sm.				Herb	DCZ 4040
Spermathophytes					
Acanthaceae					
Justicia birae A.S.Reis, F.A.Silva, A.Gil & Kameyama				Herb	MP 600
Alismataceae					
Helanthium tenellum (Mart. ex Schult & Schult.f.) Britton				Herb	MP 613
Limnocharis flava (L.) Buchenau	Х			Herb	PLV 6149
Anacardiaceae					
Anacardium occidentale L.				Treelet	DCZ 3923
Spondias mombin L.	Х			Treelet	DCZ 3921
Annonaceae					
Annona sericea Dunal	Х			Shrub	DCZ 4051
Annona exsucca DC.				Tree	COA 658
Guatteria procera R.E.Fr.	Х			Tree	DCZ 4050
Xylopia aromatica (Lam.) Mart.				Treelet	DCZ 3970
Apocynaceae					
Himatanthus cf. articulatus (Vahl) Woodson				Tree	COA 676
Mandevilla scabra (Hoffmanns. ex Roem. & Schult.) K.				Liana	DCZ 3880
Schum.					
Mandevilla tenuifolia (J.C. Mikan) Woodson				Herb	DCZ 3885
Matelea microphylla Morillo		Х		Herb	DCZ 3942
Tabernaemontana flavicans Willd. ex Roem. & Schult.				Treelet	COA 613
Tabernaemontana macrocalyx Müll. Arg.				Treelet	COA 605
Araceae					
Anthurium gracile (Rudge) Lindl.				Herb	DCZ 5017
Anthurium sp.1		Х		Herb	DCZ 3898
Arecaceae					
Mauritia flexuosa Mart.				Palm	DCZ 3961
Mauritiella armata (Mart.) Burret				Palm	DCZ 3960
Oenocarpus distichus Mart.				Palm	DCZ 3948
Syagrus cocoides Mart.				Palm	DCZ 3892
Asteraceae					
<i>Emilia fosbergii</i> Nicolson				Herb	DCZ 4046
Ichthyothere terminalis (Spreng.) S.F. Blake				Shrub	DCZ 3868
Monogereion carajensis G.M. Barroso & R.M. King		Х		Herb	DCZ 3861
Riencourtia pedunculosa (Rich.) Pruski				Herb	DCZ 3924
<i>Tilesia baccata</i> (L.f.) Pruski				Herb	DCZ 3980
Unxia camphorata L.f.				Herb	DCZ 3941
Begoniaceae					
Begonia humilis Dryand				Herb	DCZ 3973

Taxa	New for Carajás Flora	Endemic canga	Endemic SFX	Life form	Voucher
Bignoniaceae	Curujas 1 101d	cuiiga	0174		
Adenocalymma schomburgkii (DC.) L.G.Lohmann				Liana	COA 611
Amphilophium mansoanum (DC.) L.G.Lohmann				Liana	DCZ 4025
Anemopaegma carajasense A.H. Gentry ex Firetti-Leggieri &		Х		Shrub	DCZ 3914
L.G. Lohmann					
Anemopaegma longipetiolatum Sprague				Liana	DCZ 3867
<i>Jacaranda ulei</i> Bureau & K.Schum.				Shrub	DCZ 3945
Pachyptera incarnata (Aubl.) Francisco & L.G. Lohmann				Liana	DCZ 4061
Pleonotoma melioides (S.Moore) A.H.Gentry				Liana	COA 638
Pleonotoma orientalis Sandwith				Liana	DCZ 3883
Bixaceae					
Cochlospermum orinocense (Kunth) Steud.				Treelet	DCZ 3875
Boraginaceae					
<i>Cordia nodosa</i> Lam.				Tree	COA 641
Bromeliaceae					
Aechmea castelnavii Baker				Herb	COA 670
Aechmea mertensii (G.Mey.) Schult. & Schult.f.				Herb	COA 673
Aechmea tocantina Baker				Herb	AHS 2194
Ananas ananassoides (Baker) L.B. Sm.				Herb	DCZ 3891
Dyckia duckei L.B.Sm.				Herb	DCZ 3872
Fillandsia adpressiflora Mez	Х			Herb	DCZ 4034
Burmanniaceae					
<i>Burmannia capitata</i> (Walter ex J.F.Gmel.) Mart.				Herb	MP 644
<i>Burmannia flava</i> Mart.				Herb	DCZ 3903
				X X 1	D07 40(4
Cabomba furcata Schult. & Schult.f.				Herb	DCZ 3963
Commelinaceae				TT 1	DC7 (050
Commelina erecta L.				Herb	DCZ 4058
<i>Dichorisandra hexandra</i> (Aubl.) C.B. Clarke C onnaraceae				Liana	DCZ 3858
				Shrub	COA 666
<i>Rourea ligulata</i> Baker C onvolvulaceae				Sillub	COA 666
Distimake macrocalyx (Ruiz & Pav.) A.R. Simões & Staples	Х			Liana	MP 660
pomoea decora Meisn.	A			Liana	DCZ 4057
pomota accora incisin. pomota marabaensis D.F.Austin & Secco				Liana	DCZ 3873
pomoea rubens Choisy	Х			Liana	MP 672
Cucurbitaceae				Lituriu	1011 07 2
Gurania sinuata (Benth.) Cogn.				Herb	AHS 2167
Syperaceae					
Bulbostylis conifera (Kunth) C.B. Clarke				Herb	COA 624
Cyperus aggregatus (Willd.) Endl.				Herb	DCZ 3865
Cyperus laxus Lam.				Herb	DCZ 3957
Cyperus sesquiflorus (Torr.) Mattf. & Kük.				Herb	DCZ 4031
Cyperus sphacelatus Rottb.				Herb	DCZ 4042
Diplasia karatifolia Rich. in Pers.	Х			Herb	DCZ 4032
Eleocharis flavescens (Poir.) Urb.				Herb	MP 627
Eleocharis pedrovianae C.S. Nunes, R. Trevis. & A. Gil		Х		Herb	DCZ 4027
Eleocharis plicarhachis (Griseb.) Svenson				Herb	COA 678
Rhynchospora barbata (Vahl) Kunth				Herb	COA 657
Rhynchospora filiformis Vahl				Herb	DCZ 3930
Rhynchospora holoschoenoides (Rich.) Herter				Herb	MP 608
Rhynchospora seccoi C.S.Nunes, P.J.S. Silva Filho & A.Gil				Herb	DCZ 3905
<i>Scleria cyperina</i> Willd. ex Kunth				Herb	DCZ 3925
Scleria microcarpa Nees ex Kunth				Herb	COA 650
Dioscoreaceae					
D <i>ioscorea piperifolia</i> Humb. & Bonpl. ex Willd.				Liana	DCZ 3884
Dioscorea trilinguis Griseb.	Х			Liana	DCZ 3934
Eriocaulaceae		Х			

Paepalanthus fasciculoides Hensold Herb E Syngonanthus discretifolius (Moldenke) M.T.C. Watanabe X Herb E Syngonanthus heteropeplus (Körn.) Ruhland Herb E Erythroxylaceae E E Erythroxylum nelson-rosae Plowman X Shrub O	DCZ 4049 DCZ 3878 PLV 6119 MP 659 COA 672 COA 637
Syngonanthus discretifolius (Moldenke) M.T.C. Watanabe X Herb I Syngonanthus heteropeplus (Körn.) Ruhland Herb Erythroxylaceae Erythroxylum nelson-rosae Plowman X Shrub O	PLV 6119 MP 659 COA 672 COA 637
Syngonanthus heteropeplus (Körn.) Ruhland Herb Erythroxylaceae Erythroxylum nelson-rosae Plowman X Shrub	MP 659 COA 672 COA 637
Erythroxylaceae Erythroxylum nelson-rosae Plowman X Shrub O	COA 672 COA 637
Erythroxylum nelson-rosae Plowman X Shrub O	COA 637
	COA 637
Erythroxylum rufum Cav. Shrub 0	007 2006
Euphorbiaceae	007 2000
Alchornea discolor Poeppig Shrub E	DCZ 3886
Aparisthmium cordatum (A. Juss.) Baill. Tree	OCZ 3997
Astraea lobata (L.) Klotzsch Shrub E	OCZ 3955
Mabea angustifolia Spruce ex Benth. Shrub	OCZ 3987
Manihot quinquepartita Huber ex D.J.Rogers Shrub E	OCZ 3954
Manihot tristis Müll.Arg. Shrub	MP 666
Maprounea brasiliensis A.StHil. X Shrub I	OCZ 3991
Fabaceae	
Abrus melanospermus Hassk. Liana E	OCZ 3912
•	DCZ 4024
	OCZ 3869
	OCZ 3907
	OCZ 4007
	OCZ 3946
*	OCZ 3917
	DCZ 3881
v	OCZ 3919
	COA 600
	OCZ 4036
Inga leiocalycina Benth. X Tree	MP 598
	COA 622
	COA 668
	OCZ 3860
	OCZ 3876
	PLV 6158
	OCZ 4013
	OCZ 3902
	COA 603
	OCZ 3977
	COA 655
Gentianaceae	
Schultesia benthamiana Klotzsch ex Griseb.	OCZ 3928
Heliconiaceae	
Heliconia psittacorum L.f. X Herb	MP 671
Hypericaceae	
Vismia gracilis Hieron Treelet (COA 654
Iridaceae	
Cipura xanthomelas Maxim. ex Klatt Herb E	OCZ 3899
Lamiaceae	
Amasonia lasiocaulos Mart. & Schau ex Schau. Subshrub	OCZ 3947
	OCZ 3981
51	MN 697
	OCZ 4048
*	DCZ 4053
Lauraceae	
	DCZ 3874
	PLV 6100
	DCZ 4001
	OCZ 3983

Taxa	New for Carajás Flora	Endemic canga	Endemic SFX	Life form	Voucher
Lentibulariaceae		U			-
Utricularia neottioides A.St-Hil & Girard				Herb	MP 664
<i>Utricularia pusilla</i> Vahl				Herb	DCZ 3904
Utricularia subulata L.				Herb	PLV 6139
Loranthaceae					
Passovia pedunculata (Jacq.) Kuijt				Parasite	DCZ 3909
Psittacanthus eucalyptifolius (Kunth) G. Don				Parasite	DCZ 4056
Lythraceae					
Cuphea annulata Koehne				Subshrub	DCZ 3864
Cuphea carajasensis Lourteig		Х		Shrub	COA 616
Malpighiaceae					
Banisteriopsis malifolia (Nees & Mart.) B.Gates				Shrub	MN 743
Banisteriopsis stellaris (Griseb.) B.Gates				Liana	DCZ 3863
Byrsonima chrysophylla Kunth				Shrub	DCZ 3929
Heteropterys nervosa A.Juss.				Liana	COA 645
Malvaceae					
Waltheria indica L.	Х			Shrub	DCZ 4064
Marantaceae					
Monotagma plurispicatum (Körn.) K.Schum.				Herb	DCZ 4000
Marcgraviaceae					
Norantea guianensis Aubl.				Shrub	DCZ 3887
Melastomataceae					
Bellucia grossularioides (L.) Triana	Х			Shrub	DCZ 3995
Brasilianthus carajensis Almeda & Michelangeli				Herb	DCZ 3877
Clidemia capitellata (Bonpl.) D.Don				Shrub	DCZ 4020
Miconia alternans Naudin				Shrub	DCZ 4021
Miconia heliotropoides Triana				Shrub	DCZ 4008
Nepsera aquatica (Aubl.) Naudin				Herb	COA 649
Pleroma carajasense K.Rocha, R.Goldenb. & F.S.Mey		Х		Shrub	DCZ 3910
Pterolepis trichotoma (Rottb.) Cogn.				Herb	DCZ 4019
Tibouchina edmundoi Brade				Shrub	DCZ 3932
Menispermaceae					
Abuta grandifolia (Mart.) Sandwith				Shrub	COA 646
Cissampelos andromorpha DC				Liana	COA 663
Metteniusaceae					
Emmotum nitens (Benth.) Miers				Shrub	MP 601
Myrtaceae					
Eugenia punicifolia (Kunth) DC.				Shrub	DCZ 3894
Myrcia cuprea (O.Berg.) Kiaersk.				Shrub	COA 639
Myrcia splendens (Sw.) DC.				Shrub	DCZ 3965
Myrciaria floribunda (H.West ex Willd.) O.Berg				Shrub	DCZ 3915
Myrciaria glomerata O.Berg	Х			Shrub	DCZ 4010
Ochnaceae					
Ouratea castaneifolia (DC.) Engl.				Treelet	DCZ 3920
Ouratea cearensis (Tiegh.) Sastre & Offroy	Х			Shrub	COA 604
Ouratea racemiformis Ule				Shrub	DCZ 4033
Onagraceae				onitab	202 1000
Ludwigia cf. latifolia (Benth.) H.Hara	Х			Subshrub	DCZ 3967
Ludwigia nervosa (Poir.) H.Hara				Shrub	COA 674
Orchidaceae				ontub	0010/4
Catasetum boyi Mansf.	Х			Herb	JBFS 648
Catasetum boyi Mansi. Catasetum discolor (Lindl.) Lindl.	л				2
				Herb	DCZ 4030
Cyrtopodium andersonii (Lamb. ex Andrews) R.Br.	V			Herb	COA 643
Encyclia chloroleuca (Hook.) Neum.	X			Herb	JBFS 540
<i>Epidendrum strobiliferum</i> Rchb.f.	Х			Herb	COA 667
Erycina pusilla (L.) N.H.Williams & M.W.Chase				Herb	JBFS 498
Habenaria nuda Lindl				Herb	MP 609

Таха	New for	Endemic	Endemic	Life form	Voucher
Habenaria orchiocalcar Hoehne	Carajás Flora X	canga	SFX	TT 1	IDEC 210
	А			Herb Herb	JBFS 219
Polystachya concreta (Jacq.) Garay & H.R.Sweet	х			Herb	COA 669 COA 665
Rodriguezia lanceolata Ruiz & Pav. Scaphyglottis cf. livida	А			Herb	
Sobralia liliastrum Salzm. ex Lindl.				Herb	COA 671 DCZ 3888
Orobanchaceae				11010	DCZ 3888
Buchnera carajasensis Scatigna & N.Mota		х		Herb	DCZ 3931
Passifloraceae		А		TIETO	DCL 3751
Passiflora ceratocarpa F. Silveira				Liana	DCZ 4060
Passiflora picturata Ker Gawl.	Х			Liana	DCZ 3976
Passiflora tholozanii Sacco	А			Liana	COA 612
Phyllanthaceae				Lialla	00/10/12
Phyllanthus hyssopifolioides Kunth.				Herb	DCZ 4028
Phyllanthus minutulus Müll.Arg.				Herb	DCZ 4026
Phytolaccaceae				TICID	DOL 1020
Phytolacca thyrsiflora Fenzl ex J. Schmidt				Herb	DCZ 4041
Piperaceae				TICID	DOL 1011
Peperomia albopilosa D. Monteiro		Х		Herb	PLV 6169
Peperomia magnoliifolia (Jacq.) A.Dietr.		11		Herb	COA 647
Plantaginaceae				TICID	0011017
Scoparia dulcis L.				Herb	DCZ 4065
Poaceae				11010	2021009
Acroceras zizanioides (Kunth) Dandy				Herb	DCZ 4022
Andropogon bicornis L.				Herb	DCZ 3950
Axonopus cf. longispicus (Döll) Kuhlm.				Herb	DCZ 4023
Axonopus rupestris Davidse				Herb	DCZ 3896
Eleusine indica (L.) Gaertn.*				Herb	DCZ 4045
Hildaea parvispiculata C. Silva & R.P. Oliveira				Herb	PLV 6124
Ichnanthus calvescens (Nees ex Trin.) Döll				Herb	DCZ 4011
Luziola peruviana Juss. ex J.F.Gmel.				Herb	DCZ 3918
Melinis minutiflora P.Beauv.*				Herb	COA 640
Mesosetum cayennense Steud.				Herb	PLV 6117
<i>Oryza glumaepatula</i> Steud.				Herb	BFF 634
Paspalum axillare Swallen				Herb	PLV 6130
Paspalum foliiforme S.Denham				Herb	DCZ 3916
Paspalum reticulinerve Renvoize				Herb	PLV 6166
Rhytachne gonzalezii Davidse				Herb	PLV 6127
Rugoloa pilosa (Sw.) Zuloaga				Herb	DCZ 3964
Steinchisma laxum (Sw.) Zuloaga				Herb	COA 677
Taquara micrantha (Kunth) I.L.C.Oliveira & R.P.Oliveira				Herb	DCZ 3999
Trachypogon spicatus (L.f.) Kuntze				Herb	DCZ 3944
Trichanthecium cf. arctum (Swallen) Zuloaga & Morrone				Herb	DCZ 3913
Urochloa maxima (Jacq.) R.D. Webster*				Herb	DCZ 3951
Polygalaceae					
Bredemeyera divaricata (DC.) J.F.B. Pastore				Shrub	DCZ 3911
Caamembeca spectabilis (DC.) J.F.B. Pastore				Subshrub	COA 642
Polygala adenophora DC.				Herb	DCZ 3900
Portulacaceae					
Portulaca sedifolia N.E.Br.				Herb	DCZ 3862
Primulaceae					
Cybianthus detergens Mart.				Shrub	DCZ 4062
Proteaceae					
Roupala montana Aubl.				Shrub	DCZ 4063
Rhamnaceae					
<i>Gouania pyrifolia</i> Reissek	Х			Liana	DCZ 3953
Rubiaceae					
Alibertia edulis (Rich.) A. Rich. ex DC.				Shrub	DCZ 4035

Taxa	New for Carajás Flora	Endemic canga	Endemic SFX	Life form	Voucher
Borreria alata (Aubl.) DC.		<u> </u>		Herb	DCZ 3866
Borreria carajasensis E.L. Cabral & L.M. Miguel		Х		Subshrub	DCZ 3859
Borreria semiamplexicaulis E.L.Cabral				Herb	DCZ 3938
Cordiera myrciifolia (K.Schum.) C.H.Perss. & Delprete				Shrub	DCZ 3971
Coutarea hexandra (Jacq.) K.Schum.	Х			Shrub	COA 610
<i>Guettarda argentea</i> Lam.				Shrub	COA 602
Palicourea guianensis Aubl.				Treelet	DCZ 4052
Perama carajensis J.H. Kirkbr.		Х		Herb	DCZ 3879
Psychotria colorata (Willd. ex Schult.) Mull. Arg.				Herb	DCZ 4017
Psychotria hoffmannseggiana (Willd. ex Schult.) Mull. Arg.				Subshrub	COA 601
Sabicea grisea Cham. & Schltdl.				Liana	DCZ 3901
Rutaceae					
Dictyoloma vandellianum A. Juss.				Treelet	DCZ 3975
Ertela trifolia (L.) Kuntze				Subshrub	COA 607
Pilocarpus microphyllus Stapf ex Wardlew.				Shrub	COA 653
alicaceae					
Casearia arborea (Rich.) Urb.				Tree	DCZ 3982
Casearia javitensis Kunth				Shrub	DCZ 4014
Sapindaceae					
Allophylus semidentatus (Miq.) Radlk.	х			Shrub	DCZ 3959
Paullinia stellata Radlk.	X			Liana	DCZ 4044
Pseudima frutescens (Aubl.) Radlk.	X			Shrub	PLV 6151
Serjania lethalis A.StHil.				Liana	DCZ 3996
Sapotaceae				Liana	0023770
Pouteria ramiflora (Mart.) Radlk.				Treelet	DCZ 3969
Simaroubaceae				meelet	DC2 5707
Simaba guianensis Aubl.				Shrub	DCZ 3984
Simatou gutanensis Fallsi. Simarouba amara Aubl.				Shrub	DCZ 3985
				Sillub	DCZ 3983
Siparunaceae				Treelet	COA ((0
<i>Siparuna ficoides</i> S.S.Rener & Hausner Smilacaceae				meelet	COA 660
Smilax irrorata Mart. ex Griseb				Liana	DC7 2025
				Liana	DCZ 3935
Solanaceae				Herb	DC7 4050
Solanum americanum Mill.					DCZ 4059
Solanum crinitum Lam.				Treelet	COA 623
frigoniaceae				т.	004 (51
<i>Frigonia nivea</i> Cambess.				Liana	COA 651
furneraceae					DOT (MA
<i>Turnera glaziovii</i> Urb				Shrub	DCZ 4012
<i>Turnera laciniata</i> Arbo				Herb	DCZ 3993
<i>Turnera melochioides</i> Cambess.				Shrub	PLV 6160
Jrticaceae					
<i>Cecropia palmata</i> Willd.				Tree	COA 664
Velloziaceae					
<i>/ellozia glauca</i> Pohl				Herb	DCZ 3890
/erbenaceae					
Lantana trifolia L.	Х			Shrub	MN 755
<i>ippia grata</i> Schauer				Shrub	DCZ 3871
<i>Stachytarpheta cayennensis</i> (Rich.) Vahl / itaceae				Subshrub	COA 608
Cissus erosa Rich.				Liana	DCZ 3882
/ochysiaceae					
Qualea parviflora Mart.				Tree	MP 624
Kyridaceae					
<i>Kyris brachysepala</i> Kral		Х		Herb	PLV 6125
SPECIES TOTAL (254)	36	17	2		

Table 2. Areas compared by this study, respective area codes used in the multivariate analysis and number of angiosperms species recorded for each area. Serra de Campos of São Félix do Xingu (SFX) data is produced by this study, ARQ-CAN data is available in Fonseca-da-Silva et al. (2020) and Flora of the canga of the Serra de Carajás (FCC) data is available in Mota et al. (2018).

Area code	Area	Species	Cumulative species
ARQ	Serra Arqueada	149	149
S11A	Serra dos Carajás – Serra Sul 11A	230	535
S11B	Serra dos Carajás – Serra Sul 11B	201	
S11C	Serra dos Carajás – Serra Sul 11C	180	
S11D	Serra dos Carajás – Serra Sul 11D	428	
SN1	Serra dos Carajás – Serra Norte 1	383	643
SN2	Serra dos Carajás – Serra Norte 2	125	
SN3	Serra dos Carajás – Serra Norte 3	218	
SN4	Serra dos Carajás – Serra Norte 4	308	
SN5	Serra dos Carajás – Serra Norte 5	293	
SN6	Serra dos Carajás – Serra Norte 6	99	
SN7	Serra dos Carajás – Serra Norte 7	112	
SN8	Serra dos Carajás – Serra Norte 8	101	
SB	Serra dos Carajás – Serra da Bocaina	223	336
ST	Serra dos Carajás – Serra do Tarzan	211	
SFX	Serra de Campos – São Félix do Xingu	248	248

Among the 38 edaphic endemic species of canga, defined according to Giulietti et al. (2019), 17 (c. 50%) were recorded in SFX. Two of these, *Erythroxylum nelson-rosae* Plowman (Erythroxylaceae) and *Matelea microphylla* Morillo (Apocynaceae) were not previously recorded for SFX in the list of endemic edaphic species of the canga of Carajás (Giulietti et al. 2019). One species, *Mimosa dasilvae* (Fabaceae), is only known to occur in SFX.

Around 25% (60) of the 248 angiosperms registered for SFX are restricted to the Amazonian Rainforest biome, but the majority of the flora is widely distributed in open habitats throughout South America.

The vegetation of the Serra de Campos

Regarding the phytophysiognomies listed by Mota et al. (2015) for the region, the canga vegetation of the SFX has a predominance of vast spreads of scrub composed of closely disposed treelets and shrubs. Amongst them, treelets and shrubs such as *Byrsonima chrysophylla* Kunth, *Cordiera myrciifolia* (K.Schum.) C.H.Perss. & Delprete, *Anemopaegma carajasense* A.H. Gentry ex Firetti-Leggieri & L.G. Lohmann*, *Cuphea annulata* Koehne, *Lippia grata* Schauer, *Erythroxylum nelson-rosae* Plowman*, *Syagrus cocoides* Mart., as well as several species of *Myrcia* and *Eugenia*, the palm *Syagrus cocoides* Mart. and scramblers and climbers such as *Norantea guianensis* Aubl., *Cissus erosa* Rich., *Mandevilla scabra* (Hoffmanns. ex Roem. & Schult.) K. Schum. and *Smilax irrorata* Mart. ex Griseb. On more exposed, bare canga slabs, the plants grow mostly in rock crevices with presence of monocots such as *Vellozia glauca* Pohl, *Sobralia liliastrum* Salzm. ex Lindl., *Dyckia duckei* L.B. Sm. and the tuberous, low growing *Mandevilla tenuifolia* (J.C. Mikan) Woodson, as

well as the herbaceous *Borreria semiamplexicaulis* E.L.Cabral, *Perama carajensis* J.H.Kirk.*, *Begonia humilis* Dryand and *Brasilianthus carajensis* Almeda & Michelangeli*. The nodular canga has more or less continuous covering of grass and sedge, with occasional specimens of *Riencourtia pedunculosa* (Rich.) Prusky. During the expeditions we did not come across low forest groves, and our impression was that between the canga edge and the surrounding rainforest there was not much transition but a sharp substitution of the open vegetation by the associated forest types. Regarding the hydromorphic vegetation found in SFX, temporary shallow ponds with *Utricularia* species, *Burmannia flava* Mart., *Cabomba furcata* Schult. & Schult. f., *Syngonanthus caulescens* (Poir.) Ruhland and *Xyris brachysepala* Kral.* were visited. However, perennial, larger ponds of the magnitude found in the *Serra Sul* were lacking and temporary streams were not observed. There were also Palm swamps (*buritizais*), with margins occupied by *Mauritia flexuosa* Mart. and *Mauritiella armata* (Mart.) Burret, harbouring aquatic *Oryza glumaepatula* Steud., *Helanthium tenellum* (Mart. ex Schult. & Schult.f.) Britton and *Eleocharis* spp. (edaphic endemic species marked with *).

Database of the flora of Serra dos Carajás complex

The biogeographical database from the CRC of the Carajás complex was updated by our study (see supplementary data) and includes now a total of 893 angiosperms distributed in 121 families and 441 genera. For the Carajás flora (FCC), Poaceae was the most species-rich family (75 species in the FCC), followed by Fabaceae (66 spp.), Cyper-aceae (57 spp.), Rubiaceae (49 spp.), and Melastomataceae (40 spp.). The richest genera were *Rhynchospora* (24 spp.), *Miconia* (18 spp.), *Paspalum* and *Solanum* (17 spp. each), *Myrcia* and *Ipomoea* (13 spp. each), while 64% (284 genera) were represented by only a single species. The inclusion of SFX in our database increased the number of known taxa by 18 genera and 37 species not previously recorded for the canga of Carajás.

Biogeography of the Campos Rupestres on Canga of the Carajás complex

The mean angiosperm species richness for each outcrop of the Serra dos Carajás was 218 species. The NMDS and UPGMA analyses included 3451 records of 893 species across 16 sites (Fig. 3a, b). The UPGMA analyses produced statistically significant clusters (Fig. 3b) with the same major groups found by Fonseca-da-Silva et al. (2020), one comprising four of the eight areas of the Serra Norte (SN2, SN6, SN7, and SN8), while the remaining four (SN1, SN3, SN4, and N5) appear closer to the areas of Serra Sul (S11A, S11B. S11C, S11D), along with SB and ST. SA also emerged as the least similar to the Carajás complex, and SFX was found to be more similar to the group comprising SB, ST, Serra Sul and the four most species rich sites in Serra Norte (SN1, SN3, SN4, and SN5). A similar result was obtained by the NMDS analysis (Fig. 3a), also showing SA as the most dissimilar from other areas.

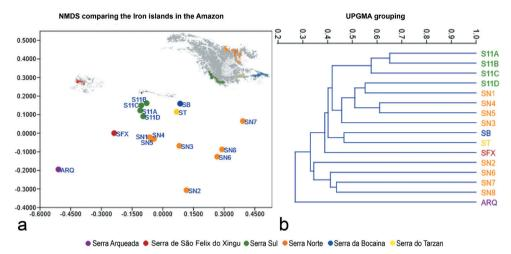


Figure 3. UPGMA (**a**) and NMDS (**b**) multivariate analysis clustering areas from FCC and SFX (see Table 2 for area codes). UPGMA cophenetic coefficient: 0.902. b. NMDS stress: 0.1859.

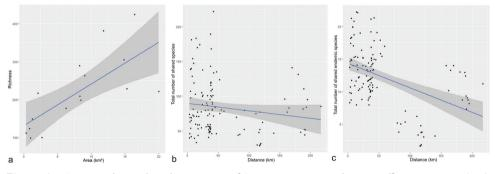


Figure 4. a Species richness plotted against area of Carajás. Pearson correlation coefficients: r = 0.806094, P = 0.001548 **b** the number of species shared between site pairs does not change significantly with geographical distance between regions. r = -0.16; P = 0.08 **c** the number of shared endemic species between site pairs declines with geographical distance between regions. r = -0.45872; P = 1.37e-07.

Species richness was significantly correlated with site area (r = 0.806094, P = 0.001548). The larger the area of each individual mountaintop (site), the larger the number of species recorded. The total number of shared species between mountaintop outcrops did not differ significantly with geographical distance across sites (r = -0.16; P = 0.08). There was a tendency of distant sites to share less species, but this trend was not significant. When the residuals of this model were evaluated they significantly departed from normality. Spearman's correlation was not significant either (*p-value* = 0.2972). However, when focusing on the number of shared endemic edaphic species versus the geographical distance between sites, we found a significant correlation, where closer sites shared more edaphic endemic species than with more distant sites (r = -0.45872; P = 1.37e-07) (Fig. 4).

Regarding the total of species of the canga, the Carajás iron islands share an average of 40% of their flora with each other. SFX has, on average, 30% of shared species with each other area. The percentage of similarity between sites was a minimum of 30% and a maximum of 55%.

Discussion

Floristic composition of Serra de Campos × other canga outcrops

The most species-rich families and genera found in the SFX coincide with those found in the Flora das cangas de Carajás (Mota et al. 2018) and SA (Fonseca-da-Silva et al. 2020), where Cyperaceae, Fabaceae, Poaceae, and Rubiaceae are among the richest plant families. Interestingly, SFX has a much higher number of Orchidaceae species than other surveys of canga in the Amazon (Koch et al. 2018; Mota et al. 2018; Fonseca-da-Silva et al. 2020). The participation of botanical specialists during collecting expeditions enhances floristic studies in the Amazon (Medeiros et al. 2014) and elsewhere, and the high number of Orchidaceae in SFX possibly reflects the specific search for this group by J.B. Silva in the region from the 1990's onwards, which may have resulted in a greater sampling effort for this group when compared to other areas.

There is a large turnover of species between outcrops (Zappi et al. 2019; Fonsecada-Silva et al. 2020) and very few species are widely distributed across these disjunct, isolated habitats. Similar to what was found by (Costa et al. 2019) in Amazonian White Sand Campinas, the isolation of the patchy canga outcrops limits dispersal and increases floristic differentiation, and the adverse conditions, such as high temperature, extreme exposure to sunlight and winds, and a relatively well defined dry season represent ecological filters for the species that occupy the canga, partly explaining the high number of endemic species in the CRC of Carajás.

As an example, only three species were recorded in all surveyed areas: the widely distributed *Riencourtia pedunculosa*, an Asteraceae common in open areas in the Amazon (Flora do Brasil under construction, Bringel 2014), and two species associated with Amazonian canga outcrops: *Brasilianthus carajensis* and *Perama carajensis*. *Perama carajensis* is a confirmed canga edaphic endemic species, and *Brasilianthus carajensis* has been collected also on granite, being locally endemic to Carajás, but not a canga edaphic endemic (Giulietti et al. 2019; Silva et al. 2020). Other four species also present wide occurrence across *campos rupestres* on canga of Carajás: *Bulbostylis conifera* (Kunth) C.B. Clarke, *Rhynchospora barbata* (Vahl) Kunth, *Rhynchospora seccoi* C.S.Nunes et al., and *Syngonanthus discretifolius* (Moldenke) M.T.C. Watanabe were recorded for SFX and many other FCC areas, except for one of them missing in SN3, SN7, SN7 and SA, respectively. Their absence in these four sites may be related to the more modest canga surface found in these areas.

Some widely distributed species from the canga of Carajás, found at more than 10 of the 16 sites surveyed, were not recorded at SFX. The absence of the common treelets *Callisthene microphylla* Warm. and *Mimosa acutistipula* var. *ferrea* Barneby (Mota et al.

2015) at SFX may be partially explained by differences in the micro-habitats between SFX and the other canga outcrops considered here. For *Brasilianthus carajensis*, distinct adaptive genetic clusters have been found in the SFX (see Silva et al. 2020), increasing the argument for the protection of the site.

The canga is typically a mosaic of different vegetation types (Mota et al. 2015, Viana et al. 2016). Some of these vegetation types are infrequent in SFX, as for example low forest groves (Mota et al. 2015), and in consequence some of the species found in these groves elsewhere are absent at SFX: *Callisthene microphylla*, *Mimosa acutistipula* var. *ferrea*, and *Cereus hexagonus* (L.) Mill. Although forest groves are closely associated with the lower scrub vegetation, the latter is more abundant in the canga plateau of SFX than the former. In plateau SFX2 of SFX the shrubby vegetation is dominant, and there are large stands of *Syagrus cocoides* Mart., a palm emerging from the impenetrable shrubbery. In the context of CRC of Carajás, this palm forms large populations only in SA and SFX.

Despite having the lowest number of species registered in the FCC, the hydromorphic vegetation found atop the plateaus is the habitat with the highest proportion of exclusive species (Pereira et al. 2016; Mota et al. 2018). Seasonal lakes and palm lakes in the SFX ensure the presence of annual aquatic species such as *Eriocaulon carajense* Moldenke, *Oryza glumaepatula* Steud., *Syngonanthus caulescens* (Poir.) Ruhland, and *Xyris brachysepala* Kral.

As a relatively large canga site isolated from the active iron mines further to the east, the SFX has been found to harbour a rich and unique vegetation, representing a suitable area for the implementation of conservation strategies. On the other hand, this canga outcrop is currently threatened by surrounding deforestation, land transformation and frequent fires, and is not included within any type of protected area.

Iron islands of Carajás and their floristic connections

The mosaic of landscapes typical of CRC of Carajás may also explain the low floristic similarity between the sites. The number of shared species represents less than half the local richness from each site separately. This brings attention to the high beta diversity among sites (Zappi et al. 2019), with a large species turnover across these disjunct outcrops. Habitat diversity associated with the size of the island-like habitats is also related to the beta diversity in French Guiana's inselbergs (Henneron et al. 2019), similarly to what is found in Andean alpine flora (Sklenář et al. 2014) and South American tepuis (Riina et al. 2019). This confirms the association between area and habitat diversity found here for the canga vegetation as an important factor for determining plant biodiversity.

The greater similarity between SFX, SB and ST, along with *Serra Sul* (S11A, S11B, S11C, and S11D) and SN1, SN3, SN4 and SN5 reflected in the UPGMA clustering patterns (Fig. 3b) suggests there is more similarity of species richness between the largest sites rather than among geographically closest areas, as observed by Fonseca-da-Silva et al. (2020) for SA. In fact, the correlation between the shared species of each canga site and their geographical distance was significant. Considering the size of each of these areas and their positive correlation with floristic richness (Fig. 4), we interpret the canga's

overall surface as being more important for floristic composition than the distance between sites in the Serra dos Carajás. Thus, the larger a canga outcrop is, the greater the number of micro-habitats it can harbour, reflecting an increased species richness and unique floristic composition of each canga site. On the other hand, that relationship (distance between areas vs shared flora) holds true when analysing shared endemic species, where shared endemic species decrease with distance at different rates (Fig. 4C).

The low number of species restricted to the Amazon (25%) and the high number of species widely distributed in South America (75%) recorded at SFX, may explain the discrepancy in the correlation between shared species and distance being negative when all species are considered, whereas it is positive for endemic species only. On a macro-scale, the majority of the species recorded in SFX have a broad distribution, occurring beyond the Amazon Rainforest, and the distance factor between different outcrops may not matter so much. On the other hand, when observing only the species endemic to Carajás, and especially edaphic endemic species, the trend is the opposite, possibly due to the local scale of observation, as elsewhere the distance between areas tends to affect the floristic similarity between island vegetations (Sklenář et al. 2014; Schrader et al. 2020). A genomic study revealed that gene flow in two endemic species of Carajás is mainly influenced by geographic distance between mountain pairs, as the rainforest surrounding different mountaintops constitutes an important barrier (Carvalho et al. 2019). Therefore, gene flow also decreases with the increase of the barrier represented by the rainforest (Carvalho et al. 2019).

Another factor that may have an impact on the contrasting effects of floristic similarity vs. distance from canga islands is the different environmental requirements of herbs, shrubs and trees, that shape their biogeographical patterns and affect speciesarea and richness-environment relationships (Schrader et al. 2020). Herbs, shrubs and trees have contrasting strategies in different environmental conditions with potential implications for community assemblage on islands. For example, herbs can form larger populations on small islands due to their smaller size, and as a result face less risk of extinction and greater dispersal capacity (Moles 2005; Thomson et al. 2010), while shrubs are associated with more stable environmental conditions, and therefore have more success on larger islands (Chiarucci et al. 2017).

Recent analyses of open vegetation in the Amazon reinforce the insular character of Amazonian canga and their low similarity to other vegetation types in the Amazonian biome (Devecchi et al. 2020). While there is some evidence that canga in Southeastern Brazil may be influenced by the surrounding Atlantic Rainforest and Cerrado (Zappi et al. 2017) these biomes are known to have a more varied life-form balance (respectively 1: 4 and 1: 7 proportion of trees over other life forms) than the Amazon Rainforest, where the life form balance is less extreme (1: 2) (Brazil Flora Group [BFG] 2015), thus it may have less floristic influence over the open vegetation found in the CRC of Carajás (Zappi et al. 2019). Therefore, in order to colonize the Amazonian CRC, shrubby or herbaceous plant species may have to come from further afield through long distance dispersal, and, if established, they may remain genetically isolated from their original populations, leading over a period of time to the patterns of endemism observed today.

Different evolutionary processes of the species occurring in CRC may also have led to different floristic composition in the outcrops. Although evolutionary studies involving species of canga in the Brazilian Amazon are just beginning (Zappi et al. 2017), the phylogeography of a species of Gesneriaceae distributed in humid rock formations in the Cerrado reveals its recent expansion into CRC vegetation during the Pleistocene (Fiorini et al. 2020). Recent and rapid radiations have been observed in mountaintops ecosystems (Salerno et al. 2012; Pirie et al. 2016; Vasconcelos et al. 2020) but more phylogenetic and phylogeographic studies are necessary to establish dating for plants species groups found in the CRC in order to understand their diversification and colonization processes.

Table 3. Species richness of the iron islands outcrops of Carajás complex (bold diagonal) along with the number of shared species (above diagonal) and distance in kilometres (below diagonal) between the centroid sites; an estimated area for each site is provided.

Sites	Area	SB	ST	ARQ	\$11A	\$11B	\$11C	\$11D	SFX	SN1	SN2	SN3	SN4	SN5	SN6	SN7	SN8
	(km ²)																
SB	19.98	221	100	47	79	80	75	135	85	124	46	84	108	101	56	57	56
ST	8.3	24	209	48	88	90	80	138	84	119	59	87	102	105	55	59	53
ARQ	1.27	140	116	149	52	44	45	80	70	75	30	52	77	62	30	29	32
S11A	15.27	59	24	92	228	139	119	170	96	143	59	89	116	101	56	54	53
S11B	8.44	54.6	30.8	82	4.5	199	107	147	77	120	53	81	96	99	49	52	48
S11C	6.26	52.5	28.8	85	10	4.5	177	140	83	110	46	72	101	91	49	41	50
\$11D	16.41	47	24.4	92.3	15.7	9.8	5.7	424	141	222	80	134	189	168	75	80	72
SFX	9.04	217	193	79.5	158	162	165	170	239	131	48	82	111	95	52	44	51
SN1	11.81	52	37.7	111	37	38	40	42	180	381	98	154	183	174	77	71	78
SN2	0.86	46.8	32.8	113	36.8	37.1	39.3	40	184	5.18	124	69	73	71	40	34	44
SN3	2.1	44.7	32	117.5	40.2	40.1	42	42.2	188	8.1	3.8	217	129	103	71	60	59
SN4	14.83	38	25	117.4	37.5	36.4	37.7	37	189	13.7	8.6	7.4	305	181	74	65	81
SN5	8.26	32.36	22.75	122	41	39	40	38.53	195	19.78	14.6	12.4	6.2	289	63	54	69
SN6	0.97	35.29	22.46	118	37.3	35.8	36.7	35.7	190	16	11	10	3	4	99	40	42
SN7	0.34	33	19	117	35.7	33.8	34	33.1	190.5	18	14	13	6	5	3	112	46
SN8	2.69	30	17	119	37	34.7	35	33	192	22	17	16	8.8	6	5.7	3.3	100

Table 4. Endemic edaphic species of the iron islands outcrops of Carajás complex (bold diagonal) along with the number of shared endemic species (above diagonal) and distance in kilometres (below diagonal) between the centroid sites.

Sites	SB	ST	ARQ	S11A	S11B	\$11C	\$11D	SFX	SN1	SN2	SN3	SN4	SN5	SN6	SN7	SN8
SB	20	15	3	17	15	16	19	11	18	11	15	15	13	11	11	12
ST	24	16	2	14	13	14	15	9	15	9	12	11	11	9	10	10
ARQ	140	116	7	5	4	5	7	5	6	3	4	5	3	2	2	4
S11A	59	24	92	24	17	21	22	14	21	10	16	17	13	11	9	12
S11B	54.6	30.8	82	4.5	18	18	19	10	15	14	14	13	12	10	8	10
S11C	52.5	28.8	85	10	4.5	21	21	13	11	10	15	15	13	10	9	12
\$11D	47	24.4	92.3	15.7	9.8	5.7	25	14	21	11	18	19	14	12	12	14
SFX	217	193	79.5	158	162	165	170	17	13	9	13	12	8	9	7	9
SN1	52	37.7	111	37	38	40	42	180	29	15	20	22	19	13	12	16
SN2	46.8	32.8	113	36.8	37.1	39.3	40	184	5.18	16	15	14	14	11	8	12
SN3	44.7	32	117.5	40.2	40.1	42	42.2	188	8.1	3.8	23	20	15	15	12	15
SN4	38	25	117.4	37.5	36.4	37.7	37	189	13.7	8.6	7.4	24	18	14	12	17
SN5	32.36	22.75	122	41	39	40	38.53	195	19.78	14.6	12.4	6.2	20	11	9	15
SN6	35.29	22.46	118	37.3	35.8	36.7	35.7	190	16	11	10	3	4	15	8	10
SN7	33	19	117	35.7	33.8	34	33.1	190.5	18	14	13	6	5	3	14	10
SN8	30	17	119	37	34.7	35	33	192	22	17	16	8.8	6	5.7	3.3	17

Conclusions

This is the most complete study analysing a database of canga outcrop islands in the Amazon thus far. Our data suggest higher shared similarity between largest sites and higher species richness. We show that species richness in these vegetation islands reveals complex biogeographic patterns and relatively high beta diversity. Outcrop size seemed to be more important than geographical proximity between outcrops, and this should be taken into account when drafting conservation and compensation measures for the canga. There are still inaccessible canga outcrops towards the north of the state of Pará that remain unexplored, and their study would certainly yield interesting information to be added to the present findings.

Acknowledgements

We are grateful to the Museu Paraense Emílio Goeldi (MPEG) and Instituto Tecnológico Vale (ITV) for essential infrastructure and support for this project, and to Priscila O. Rosa, from the Herbarium HEPH, for providing specimen images. We also acknowledge the financial support provided by the Conselho Nacional de Desenvolvimento Científico e Tecnológico (CNPq) for grants for COA and RGBS, and CAPES (JL). DCZ currently holds a research grant from CNPq. Invaluable help was provided by specialist botanists Aline Stadnik, Ana Carolina Mezzonato, Beatriz Gomes, Edgar Afonso, Edley Pessoa, Jovani Pereira, Layla Schneider, Matheus Cota, Mayara Pastore, Paulo Gonella, and Valdir Silva-Junior in specimen naming. We thank Nigel P. Taylor for revising the English. We also thank our colleague Alice Hiura for technical support and Fernando Marino Gomes dos Santos for critical reading.

Data availability statement: All supplementary data can be accessed at figshare repository: https://doi.org/10.6084/m9.figshare.12053487

References

- Ab'saber AN (1986) Geomorfologia da região. In: Almeida JMG (Ed.) Carajás: desafio político, ecologia e desenvolvimento. CNPq, Brasília, 88–124.
- Adeney JM, Christensen NL, Vicentini A, Cohn-Haft M (2016) White-sand Ecosystems in Amazonia. Biotropica 48(1): 7–23. https://doi.org/10.1111/btp.12293
- Alves RJV, Kolbek J (2010) Can campo rupestre vegetation be floristically delimited based on vascular plant genera? Plant Ecology 207(1): 67–79. https://doi.org/10.1007/s11258-009-9654-8
- Angiosperm Phylogeny Group (2016) An update of the Angiosperm Phylogeny Group classification for the orders and families of flowering plants: APG IV. Botanical Journal of the Linnean Society 181(1): 1–20. https://doi.org/10.1111/boj.12385
- Antonelli A (2015) Multiple origins of mountain life. Nature 524(7565): 300–301. https://doi. org/10.1038/nature14645

- Barres L, Batalha-Filho H, Schnadelbach AS, Roque N (2019) Pleistocene climatic changes drove dispersal and isolation of Richterago discoidea (Asteraceae), an endemic plant of campos rupestres in the central and eastern Brazilian sky islands. Botanical Journal of the Linnean Society 189(2): 132–152. https://doi.org/10.1093/botlinnean/boy080
- Bonatelli IAS, Perez MF, Peterson AT, Taylor NP, Zappi DC, Machado MC, Koch I, Pires AHC, Moraes EM (2014) Interglacial microrefugia and diversification of a cactus species complex: Phylogeography and palaeodistributional reconstructions for Pilosocereus aurisetus and allies. Molecular Ecology 23(12): 3044–3063. https://doi.org/10.1111/mec.12780
- Brazil Flora Group [BFG] (2015) Growing knowledge: an overview of Seed Plant diversity in Brazil. Rodriguésia 66: 1085–1113. https://doi.org/10.1590/2175-7860201566411
- Bringel JB de AJ (2014) Contribuição ao estudo de Heliantheae (Asteraceae): Revisão taxonômica e filogenia de Riencourtia Cass. Universidade de Brasília.
- Carvalho CS, Lanes ÉCM, Silva AR, Caldeira CF, Carvalho-Filho N, Gastauer M, Imperatriz-Fonseca VL, Nascimento Júnior W, Oliveira G, Siqueira JO, Viana PL, Jaffé R (2019) Habitat Loss Does Not Always Entail Negative Genetic Consequences. Frontiers in Genetics 10: 1011. https://doi.org/10.3389/fgene.2019.01101
- Chiarucci A, Fattorini S, Foggi B, Landi S, Lazzaro L, Podani J, Simberloff D (2017) Plant recording across two centuries reveals dramatic changes in species diversity of a Mediterranean archipelago. Scientific Reports 7(1): 5415. https://doi.org/10.1038/s41598-017-05114-5
- Costa FM, Terra-Araujo MH, Zartman CE, Cornelius C, Carvalho FA, Hopkins MJG, Viana PL, Prata EMB, Vicentini A (2019) Islands in a green ocean: Spatially structured endemism in Amazonian white-sand vegetation. Biotropica 52(1): 34–45. https://doi.org/10.1111/btp.12732
- Devecchi MF, Lovo J, Moro MF, Andrino CO, Barbosa-Silva RG, Viana PL, Giulietti AM, Antar G, Watanabe MTC, Zappi DC (2020) Beyond forests in the Amazon: Biogeography and floristic relationships of the Amazonian savannas. Botanical Journal of the Linnean Society 193(4): 478–503. https://doi.org/10.1093/botlinnean/boaa025
- Filgueiras TS, Nogueira PE, Brochado AL, Gualla II GF (1994) Caminhamento um método expedito para levantamentos florísticos qualitativos. Cadernos de Geociências 12: 39–43.
- Fiorini CF, Miranda MD, Silva-Pereira V, Barbosa AR, Oliveira UD, Kamino LHY, Mota NFDO, Viana PL, Borba EL (2019) The phylogeography of Vellozia auriculata (Velloziaceae) supports low zygotic gene flow and local population persistence in the campo rupestre, a Neotropical OCBIL. Botanical Journal of the Linnean Society 191(3): 381–398. https://doi.org/10.1093/botlinnean/boz051
- Fiorini CF, Peres EA, da Silva MJ, Araujo AO, Borba EL, Solferini VN (2020) Phylogeography of the specialist plant Mandirola hirsuta (Gesneriaceae) suggests ancient habitat fragmentation due to savanna expansion. Flora 262: 151522. https://doi.org/10.1016/j.flora.2019.151522
- Flora do Brasil (under construction) Flora do Brasil online 2020, Jardim Botânico do Rio de Janeiro. http://floradobrasil.jbrj.gov.br/reflora/listaBrasil/ConsultaPublicaUC/Resultado-DaConsultaNovaConsulta.do#CondicaoTaxonCP [March 8, 2020]
- Fonseca-da-Silva TL, Lovo J, Zappi DC, Moro MF, Leal E da S, Maurity C, Viana PL (2020) Plant species on Amazonian canga habitats of Serra Arqueada: The contribution of an isolated outcrop to the floristic knowledge of the Carajás region, Pará, Brazil. Brazilian Journal of Botany 43(2): 315–330. https://doi.org/10.1007/s40415-020-00608-5

- Gagen EJ, Levett A, Paz A, Gastauer M, Caldeira CF, Valadares RB da S, Bitencourt JAP, Alves R, Oliveira G, Siqueira JO, Vasconcelos PM, Southam G (2019) Biogeochemical processes in canga ecosystems: Armoring of iron ore against erosion and importance in iron duricrust restoration in Brazil. Ore Geology Reviews 107: 573–586. https://doi.org/10.1016/j. oregeorev.2019.03.013
- Giulietti AM, Abreu I, Viana PL, Furtini Neto AE, Siqueira JO, Pastore M, Harley R, Mota NFO, Watanabe MTC, Zappi D (2018) Guia das Espécies Invasoras e outras que requerem manejo e controle no S11D, Floresta Nacional de Carajás, Pará. Instituto Tecnológico Vale, Belém, 160 pp.
- Giulietti AM, Giannini TC, Mota NFO, Watanabe MTC, Viana PL, Pastore M, Silva UCS, Siqueira MF, Pirani JR, Lima HC, Pereira JBS, Brito RM, Harley RM, Siqueira JO, Zappi DC (2019) Edaphic Endemism in the Amazon: Vascular Plants of the canga of Carajás, Brazil. Botanical Review 85(4): 357–383. https://doi.org/10.1007/s12229-019-09214-x
- Gröger A, Huber O (2007) Rock outcrop habitats in the Venezuelan Guayana lowlands: Their main vegetation types and floristic components. Revista Brasileira de Botanica. Brazilian Journal of Botany 30(4): 599–609. https://doi.org/10.1590/S0100-84042007000400006
- Henneron L, Sarthou C, de Massary J, Ponge J (2019) Habitat diversity associated to island size and environmental filtering control the species richness of rock-savanna plants in neotropical inselbergs. Ecography 42(9): 1536–1547. https://doi.org/10.1111/ecog.04482
- Humboldt A (1805) Essai sur la géographie des plantes: accompagné d'un tableau physique des régions équinoxiales, fondé sur des mesures exécutées, depuis le dixième degré de latitude boréale jusqu'au dixième degré de latitude australe, pendant les années 1799, 1800, 1801, 1802 et 1803 ([Reprod.]) par Al. de Humboldt.: 159. https://doi.org/10.5962/bhl.title.9309
- IPNI (2019) The International Plant Names Index. http://www.ipni.org [April 22, 2019]
- Jacobi CM, do Carmo FF, Vincent RC, Stehmann JR (2007) Plant communities on ironstone outcrops: A diverse and endangered Brazilian ecosystem. Biodiversity and Conservation 16(7): 2185–2200. https://doi.org/10.1007/s10531-007-9156-8
- Koch AK, Miranda JC, Hall CF, Koch AK, Miranda JC, Hall CF (2018) Flora of the canga of the Serra dos Carajás, Pará, Brazil: Orchidaceae. Rodriguésia 69(1): 165–188. https://doi. org/10.1590/2175-7860201869115
- Kok PJR, Russo VG, Ratz S, Means DB, MacCulloch RD, Lathrop A, Aubret F, Bossuyt F (2017) Evolution in the South American "Lost World": Insights from multilocus phylogeography of stefanias (Anura, Hemiphractidae, *Stefania*). Journal of Biogeography 44(1): 170–181. https://doi.org/10.1111/jbi.12860
- Leal BSS, Palma da Silva C, Pinheiro F (2016) Phylogeographic Studies Depict the Role of Space and Time Scales of Plant Speciation in a Highly Diverse Neotropical Region. Critical Reviews in Plant Sciences 35(4): 215–230. https://doi.org/10.1080/07352689.2016.1254494
- Legendre P, Legendre L (2012) Numerical Ecology. Elsevier Academic Press, Amsterdam.
- Medeiros H, Obermuller FA, Daly D, Silveira M, Castro W, Forzza RC (2014) Botanical advances in Southwestern Amazonia: The flora of Acre (Brazil) five years after the first Catalogue. Phytotaxa 177(2): 101. https://doi.org/10.11646/phytotaxa.177.2.2
- Moles AT (2005) A Brief History of Seed Size. Science 307(5709): 576–580. https://doi. org/10.1126/science.1104863

- Mota NF de O, Martins FD, Viana PL (2015) Vegetação sobre Sistemas Ferruginosos da Serra dos Carajás. In: Carmo FF, Kamino LHY (Eds) Geossistemas Ferruginosos no Brasil. Instituto Prístino, Belo Horizonte, 289–315.
- Mota MR, Pinheiro F, Leal BS dos S, Sardelli CH, Wendt T, Palma-Silva C (2020) From microto macroevolution: Insights from a Neotropical bromeliad with high population genetic structure adapted to rock outcrops. Heredity. https://doi.org/10.1038/s41437-020-00359-9
- Mota NF de O, Watanabe MTC, Zappi DC, Hiura AL, Pallos J, Viveiros R, Giulietti AM, Viana PL (2018) Amazon canga: The unique vegetation of Carajás revealed by the list of seed plants. Rodriguésia 69: 1435–1487. https://doi.org/10.1590/2175-7860201869336
- Oksanen J, Blanchet FG, Friendly M, Kindt R, Legendre P, McGlinn D, Minchin PR, O'Hara RB, Simpson GL, Solymos P, Stevens MHH, Szoecs E, Wagner H (2010) vegan: Community Ecology Package. https://CRAN.R-project.org/package=vegan
- Pereira JBDS, Salino A, Arruda A, Stützel T (2016) Two New Species of Isoetes (Isoetaceae) from northern Brazil. Phytotaxa 272(2): 141–148. https://doi.org/10.11646/phytotaxa.272.2.5
- Perrigo A, Hoorn C, Antonelli A (2019) Why mountains matter for biodiversity. Journal of Biogeography. PeerJ Preprints 7: e27768v1. https://doi.org/10.7287/peerj.preprints.27768
- Pirie MD, Oliver EGH, Mugrabi de Kuppler A, Gehrke B, Le Maitre NC, Kandziora M, Bellstedt DU (2016) The biodiversity hotspot as evolutionary hot-bed: Spectacular radiation of Erica in the Cape Floristic Region. BMC Evolutionary Biology 16(1): 190. https://doi. org/10.1186/s12862-016-0764-3
- Prance GT (1996) Islands in Amazonia. Philosophical Transactions of the Royal Society of London. Series B, Biological Sciences 351(1341): 823–833. https://doi.org/10.1098/rstb.1996.0077
- Riina R, Berry PE, Huber O, Michelangeli FA (2019) Vascular plants and bryophytes. In: Rull V, Vegas-Vilarrúbia T, Huber O, Señaris C (Eds) Biodiversity of Pantepui. Elsevier, 121–147. https://doi.org/10.1016/B978-0-12-815591-2.00006-9
- Salerno PE, Ron SR, Señaris JC, Rojas-Runjaic FJM, Noonan BP, Cannatella DC (2012) Ancient tepui summits harbor young rather than old lineages of endemic frogs. Evolution 66(10): 3000–3013. https://doi.org/10.1111/j.1558-5646.2012.01666.x
- Salino A, Arruda AJ, Almeida TE (2018) Ferns and lycophytes from Serra dos Carajás, an Eastern Amazonian mountain range. Rodriguésia 69(3): 1417–1434. https://doi.org/10.1590/2175-7860201869335
- Särkinen T, Pennington RT, Lavin M, Simon MF, Hughes CE (2012) Evolutionary islands in the Andes: persistence and isolation explain high endemism in Andean dry tropical forests: Evolutionary islands in the Andes. Journal of Biogeography 39(5): 884–900. https://doi. org/10.1111/j.1365-2699.2011.02644.x
- Schettini AT, Leite MGP, Messias MCTB, Gauthier A, Li H, Kozovits AR (2018) Exploring Al, Mn and Fe phytoextraction in 27 ferruginous rocky outcrops plant species. Flora 238: 175–182. https://doi.org/10.1016/j.flora.2017.05.004
- Schrader J, König C, Triantis KA, Trigas P, Kreft H, Weigelt P (2020) Species-area relationships on small islands differ among plant growth forms. Sandel B (Ed.). Global Ecology and Biogeography 29(5): 814–829. https://doi.org/10.1111/geb.13056

- Silva AR, Resende-Moreira LC, Carvalho CS, Lanes ECM, Ortiz-Vera MP, Viana PL, Jaffé R (2020) Range-wide neutral and adaptive genetic structure of an endemic herb from Amazonian Savannas. Abdelaziz M (Ed.). AoB PLANTS 12: 1–11. https://doi.org/10.1093/aobpla/plaa003
- Sklenář P, Hedberg I, Cleef AM (2014) Island biogeography of tropical alpine floras. Gillman LN (Ed). Journal of Biogeography 41: 287–297. https://doi.org/10.1111/jbi.12212
- Thiers B (continuously updated) Index Herbariorum. http://sweetgum.nybg.org/science/ih/ [January 1, 2020]
- Thomson FJ, Moles AT, Auld TD, Ramp D, Ren S, Kingsford RT (2010) Chasing the unknown: predicting seed dispersal mechanisms from plant traits: Predicting plant dispersal mechanisms. Journal of Ecology 98(6): 1310–1318. https://doi.org/10.1111/j.1365-2745.2010.01724.x
- Vasconcelos TNC, Alcantara S, Andrino CO, Forest F, Reginato M, Simon MF, Pirani JR (2020) Fast diversification through a mosaic of evolutionary histories characterizes the endemic flora of ancient Neotropical mountains. Proceedings. Biological Sciences 287(1923): 20192933. https://doi.org/10.1098/rspb.2019.2933
- Viana PL, Mota NF de O, Gil A dos SB, Salino A, Zappi DC, Harley RM, Ilkiu-Borges AL, Secco R de S, Almeida TE, Watanabe MTC, dos Santos JUM, Trovó M, Maurity C, Giulietti AM (2016) Flora of the cangas of the Serra dos Carajás, Pará, Brazil: History, study area and methodology. Rodriguésia 67: 1107–1124. https://doi.org/10.1590/2175-7860201667501
- Zappi DC, Moro MF, Meagher TR, Nic Lughadha E (2017) Plant Biodiversity Drivers in Brazilian Campos Rupestres: Insights from Phylogenetic Structure. Frontiers of Plant Science 8: 2141. https://doi.org/10.3389/fpls.2017.02141
- Zappi DC, Moro MF, Walker B, Meagher T, Viana PL, Mota NFO, Watanabe MTC, Lughadha EN (2019) Plotting a future for Amazonian canga vegetation in a campo rupestre context. PLoS One 14(8): e0219753. https://doi.org/10.1371/journal.pone.0219753

Supplementary material I

Investigating plant beta diversity of canga outcrops

Authors: Caroline Oliveira Andrino, Rafael Gomes Barbosa Silva, Juliana Lovo, Pedro Lage Viana, Marcelo Freire Moro, Daniela Cristina Zappi

Data type: species data

- Copyright notice: This dataset is made available under the Open Database License (http://opendatacommons.org/licenses/odbl/1.0/). The Open Database License (ODbL) is a license agreement intended to allow users to freely share, modify, and use this Dataset while maintaining this same freedom for others, provided that the original source and author(s) are credited.
- Link: https://doi.org/10.3897/phytokeys.165.54819.suppl1